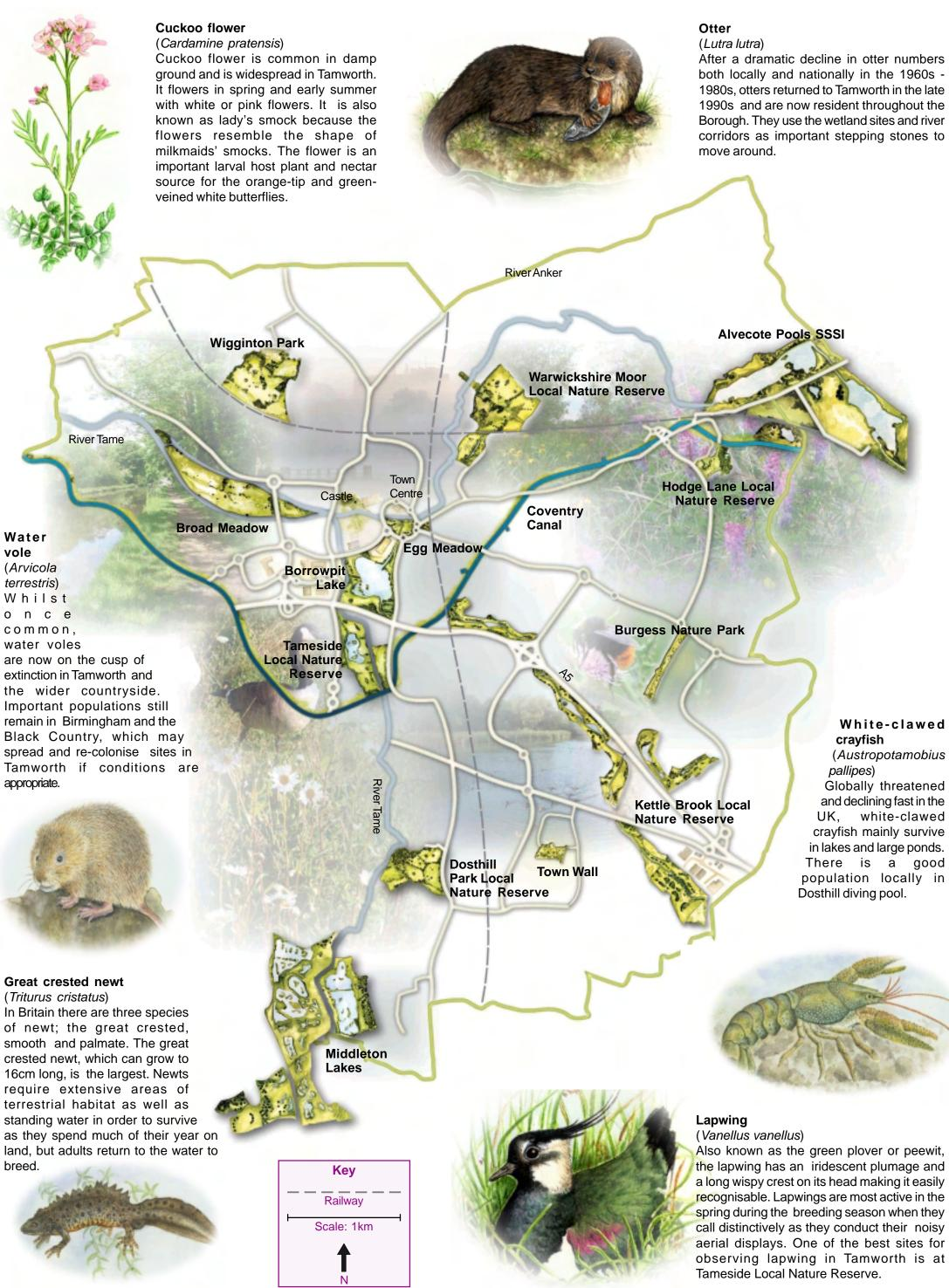
Exploring Tamworth's Wild Spaces





Local Volunteer Groups

Volunteers all over Tamworth Borough are working to improve their local wild spaces for both people

and wildlife, thanks to the Wild about Ta mwortf project. This project started in 2003 and is a partnership between Staffordshire Wildlife Trust, Tamworth Borough Council



and local communities across the borough.

What have volunteers done so far?

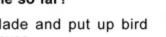


- · Made and put up bird boxes
- Constructed benches
- Footpath maintenance
- with local schools
- Constructed otter holts
- Produced leaflets
- Tree thinning
- Habitat management
- Fundraising
- events
- ...and much more!

For a current programme of activities and events,

or information please contact Staffordshire Wildlife Trust. Tel: 01889 880100 or email: info@staffswildlife.org.uk





- Environmental education

- Organised and run
- Constructed fences
- Hedgelaying

any further



Acknowledgements



Tamworth is situated to the north-east of Birmingham. It is easily accessed via the M42 from the east or the A5 from the west.

Staffordshire Wildlife Trust manages over 2,000 acres of land within the County for the benefit of wildlife and people. We are a registered charity (No. 259558) whose income depends largely on the support of our 16,000 plus members. If you care about wildlife and the environment, then why not join us today?

To join, or for other information, contact: Staffordshire Wildlife Trust, The Wolseley Centre, Wolseley Bridge, Stafford, ST17 0WT. 01889 880100 info@staffs-wildlife.org.uk www.staffs-wildlife.org.uk



Tamworth Borough Council are the landowners of the sites and work in partnership with the Wildlife Trust to support the community in improving the environment for

the benefit of both people and wildlife. Tamworth Borough Council, Marmion House. Lichfield Street, Tamworth, B79 7BZ. enquiries@tamworth.gov.uk 01827 709709

www.tamworth.gov.uk

Artwork: Mandy Austin, Felicity Rose Cole Photo credits: Kath Stapley, Mandy Austin, Mark Blackburn, Esther Siswick, Darin Smith

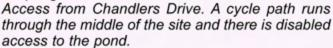
> Leaflet produced October 2010 Text only available in large print



This leaflet produced using 100% chlorine-free wood pulp taken from sustainable, managed forests.

Hodge Lane Local Nature Reserve,

Amington This site consists of oak woodland, ponds and a meadow which is ablaze with wild flowers in spring and summer.



Egg Meadow

Right in the centre of town, this would seem an unlikely place for wildlife. But look out for a wonderful display of snake's head fritillaries (left) and many other wild flowers in the meadow in spring each year.

INVESTOR IN PROPER

Access from the Snow Dome car park. A circular cycle path

runs around the outside of this site.

Staffordshire Wildlife Trust



Exploring Tamworth's Wild Spaces

Discover 14 wildlife sites in Tamworth Borough



Working for a Living Landscape

Coventry Canal

Enjoy a walk across the borough along 6 miles of towpath. You can visit reserves such as Tameside, Hodge Lane and Alvecote Pools along the way. Access from many surrounding roads. Much of the canal is accessible to wheelchairs and pushchairs.

Kettle Brook Local Nature Reserve, Lakeside, Stoneydelph, Belgrave and Wilnecote

This large site is made up of areas known as Lakeside, Belgrave Lakes and Quarry Hill. It has a variety of habitats, including woodland, grassland, lakes and the Kettle Brook itself which runs the length of the site.



Access from many surrounding roads. Much of this site has surfaced paths and is accessible to wheelchairs and pushchairs.

> Dosthill Park LNR Take a walk through



See a variety of mature trees in this 18 hectare park. Species include oak, lime, hornbeam, beech, ash, field maple and horse chestnut.

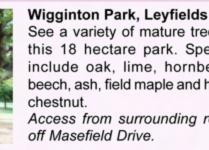
This island between the River Tame and the flood relief channel is an ideal habitat for herons, skylarks,



of Broad Meadow.

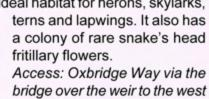
Warwickshire Moor LNR , Bolehall

Explore this beautiful wetland site adjacent to the River Anker, and see an array of dragonflies darting between the pools in the summer. Access from Moor Lane (Bolehall)



Access from surrounding roads off Masefield Drive.

Broad Meadow, Riverside





Alvecote Pools SSSI, Amington Partly in Tamworth, and partly in North Warwickshire,



this site is important for birds. dragonflies and orchids. It has a series of shallow pools along the River Anker. Access from Alvecote Priory, Robey's Lane.

Town Wall, Wilnecote

Enjoy a walk around this busy community site and see the grassland and woodland species in the heart of a residential area. Access from Sycamore, off Hockley Road.



Borrowpit Lake, Kettlebrook Enjoy a walk around this lake, and see many of Tamworth's famous swans and many other wetland birds. Access is from the Snow Dome car park.



Tameside Local Nature Reserve, Fazeley



Take a circular walk around this site, and watch lapwings, cormorants and terns on the islands. Water voles and grass snakes can also be seen here. Access is from Fazeley Road.

Burgess Nature Park, Glascote

Enjoy a circular walk around this popular community site and take the opportunity to play on the amenity land and admire the woodland areas. Access from Caradoc or Glascote Road



the park and down to the River Tame, where you will be rewarded with a wonderful view of Dosthill Quarries, Middleton Lakes and beyond. Access from Blackwood Road.

Middleton Lakes

This RSPB site consists of a series of disused guarries which have been reclaimed and landscaped

to form a series of large lakes on which a huge variety of bird life can be seen. The will site be developed as a nature reserve over the next few years. For more information



contact RSPB on 01827 259454 or middletonlakes@rspb.org.uk